



Tay Forest District

Kinnoull, Deuchny, Binn Hill & Paddockmuir Forests

Map 1: Location Map Key Strategic Designations & Viewpoints

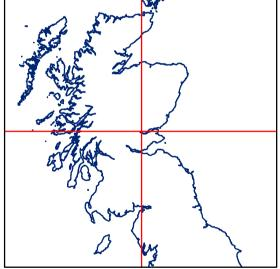
Legend

FE roads

Forest Plan Area

SAC (Firth of Tay & Eden Estuary)

SPA, & Ramsar Site (Firth of Tay & Eden Estuary) SSSI (Inner Tay Estuary)



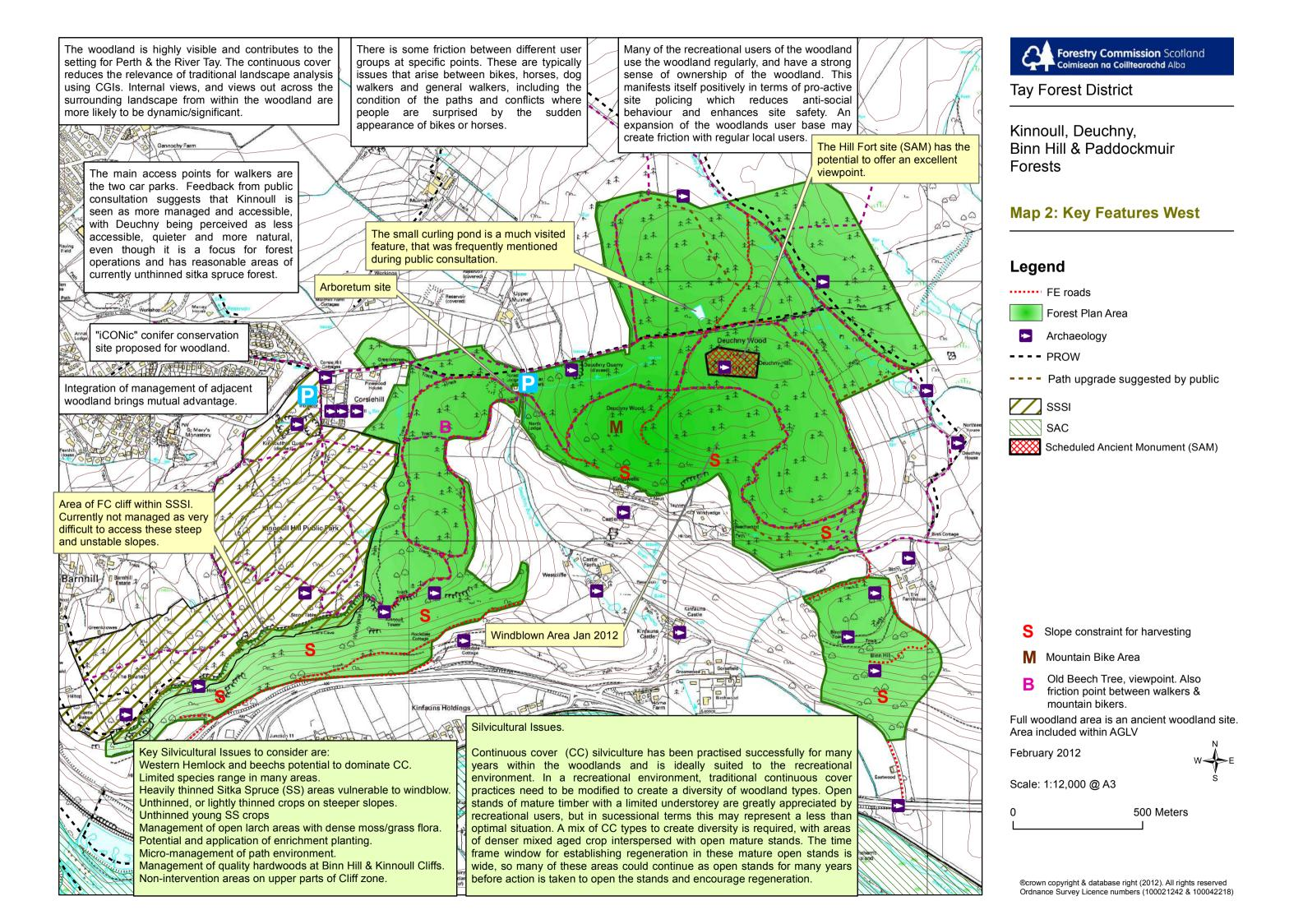
February 2012

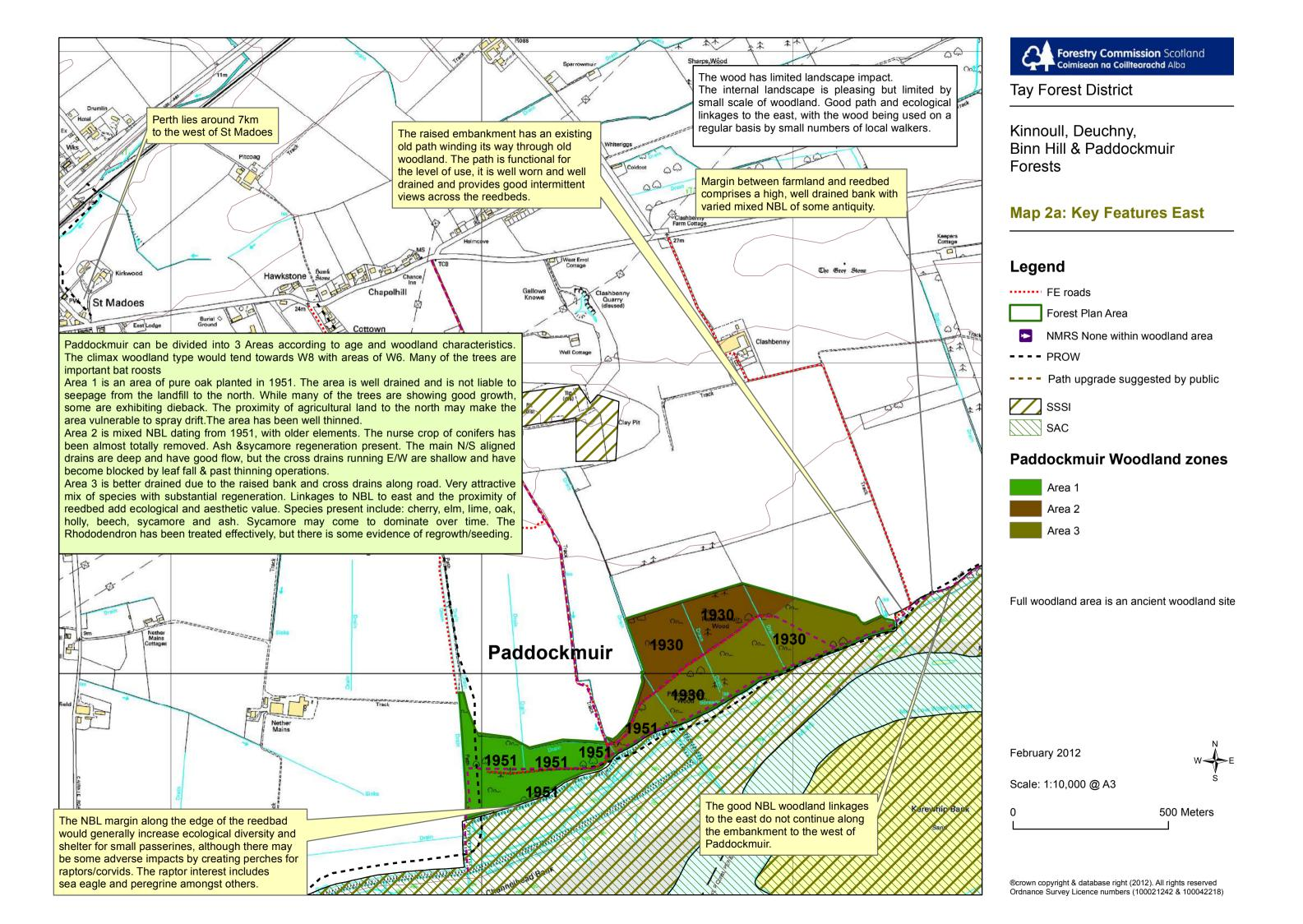
Scale: 1:50,000 @ A3

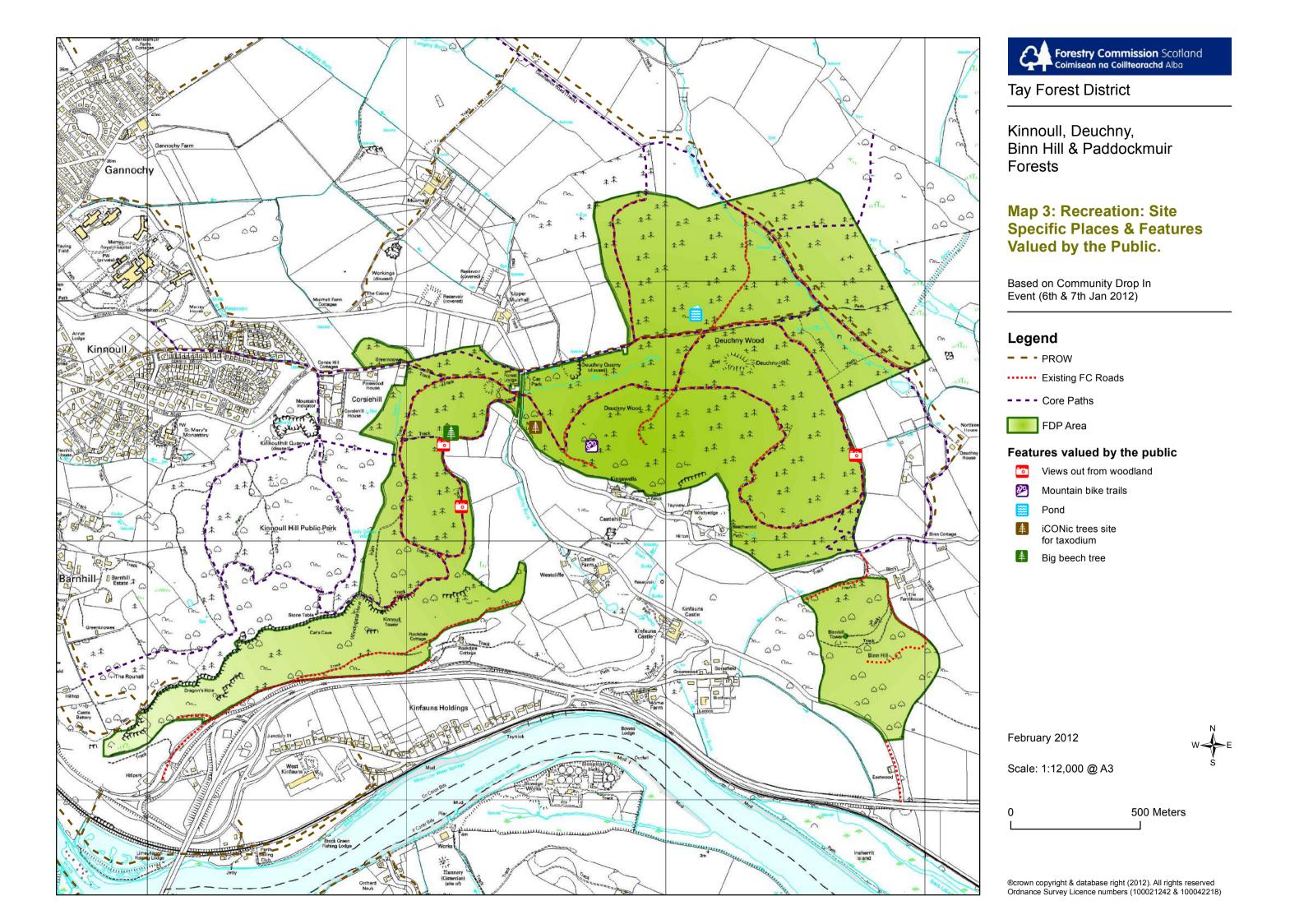
N E

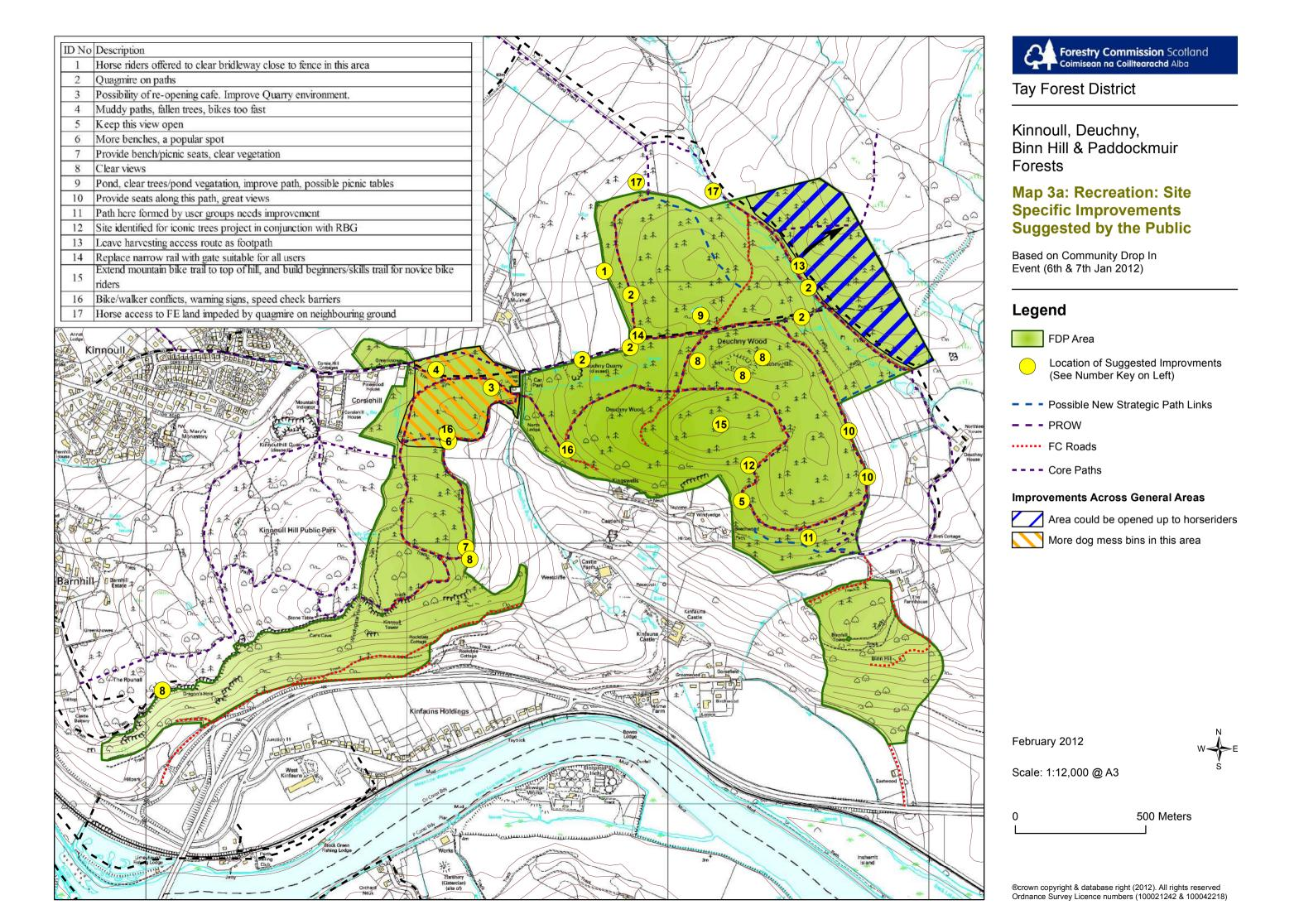
0 500 1,000 Meters

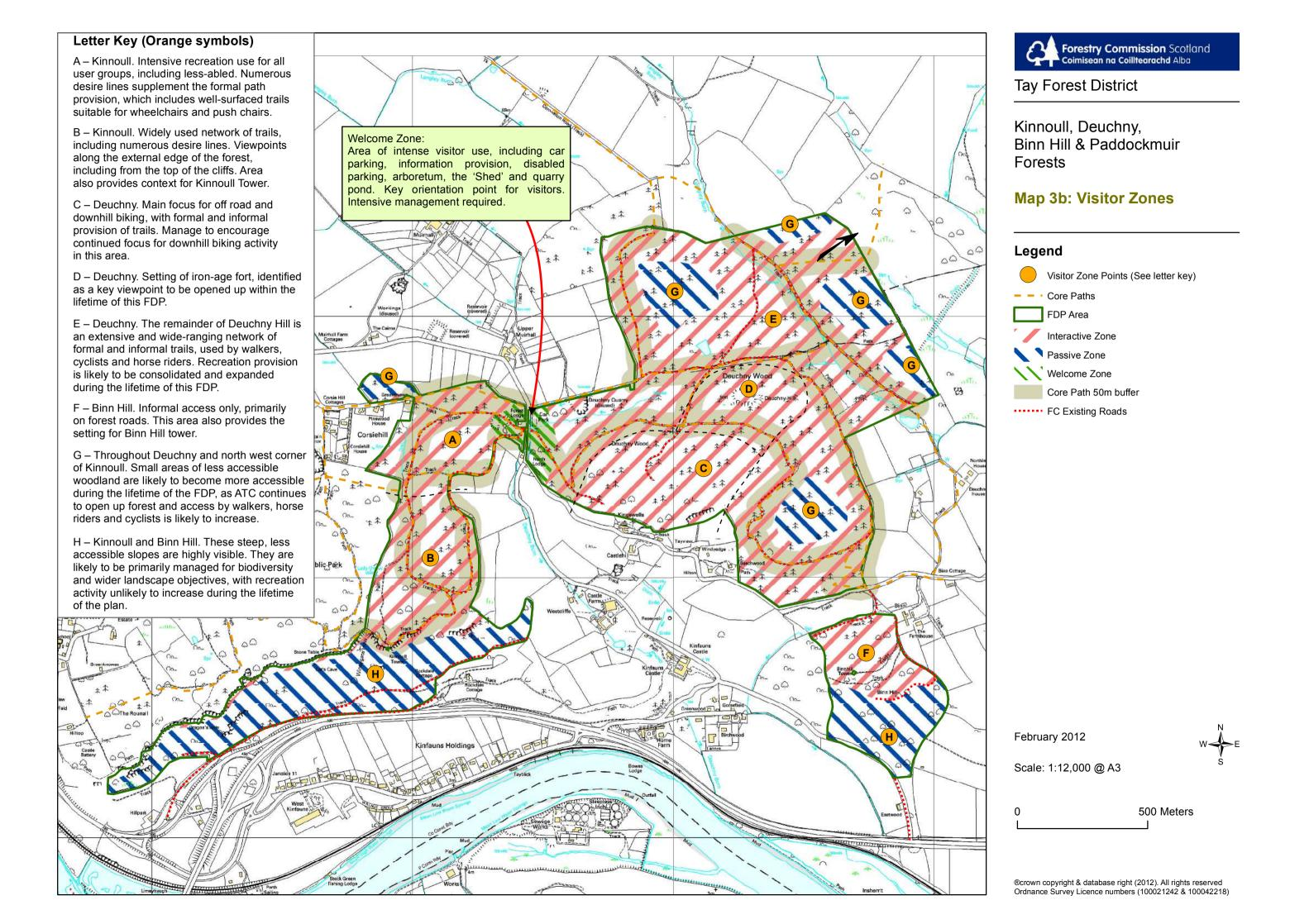
®crown copyright & database right (2012). All rights reserved Ordnance Survey Licence numbers (100021242 & 100042218)

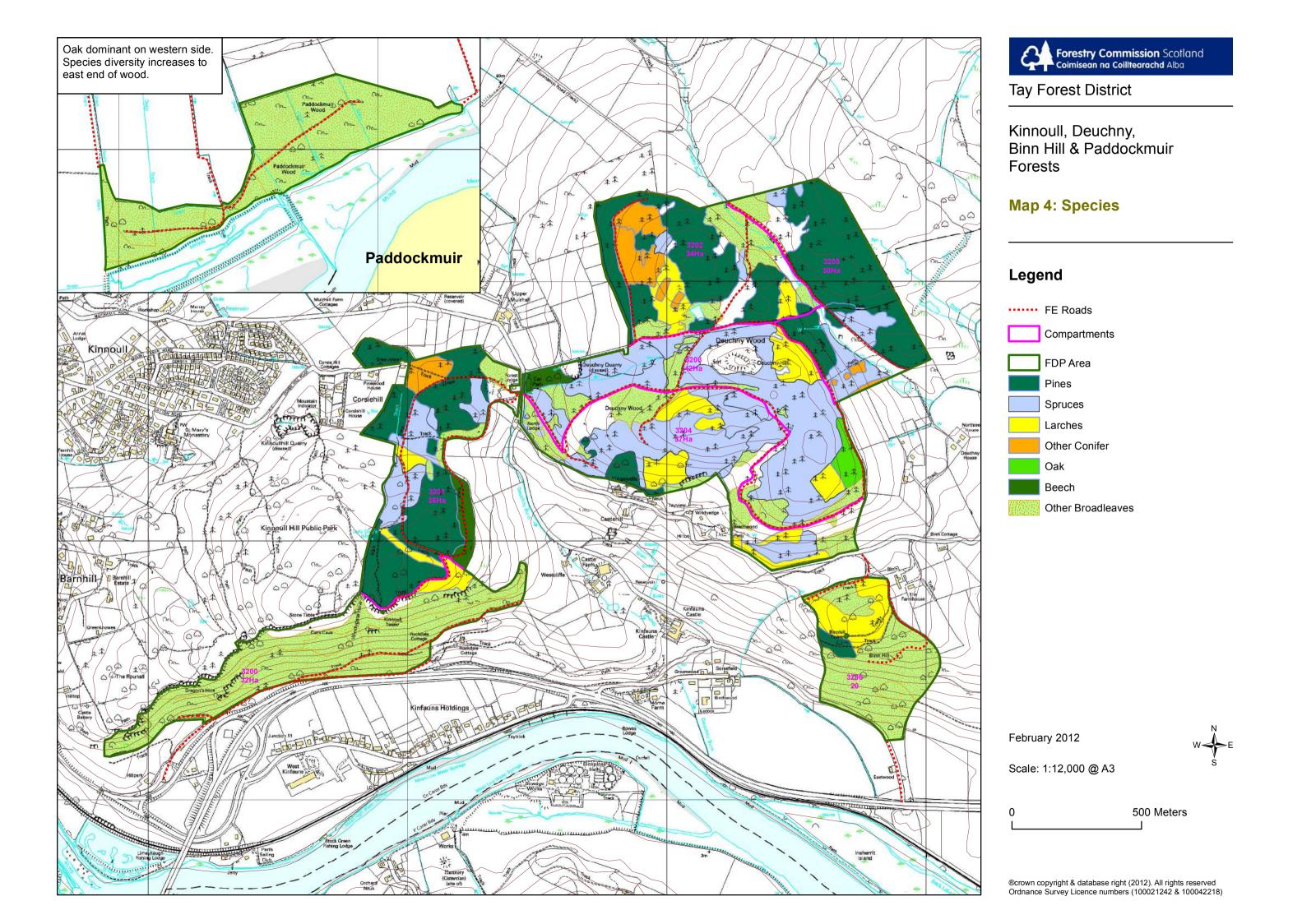


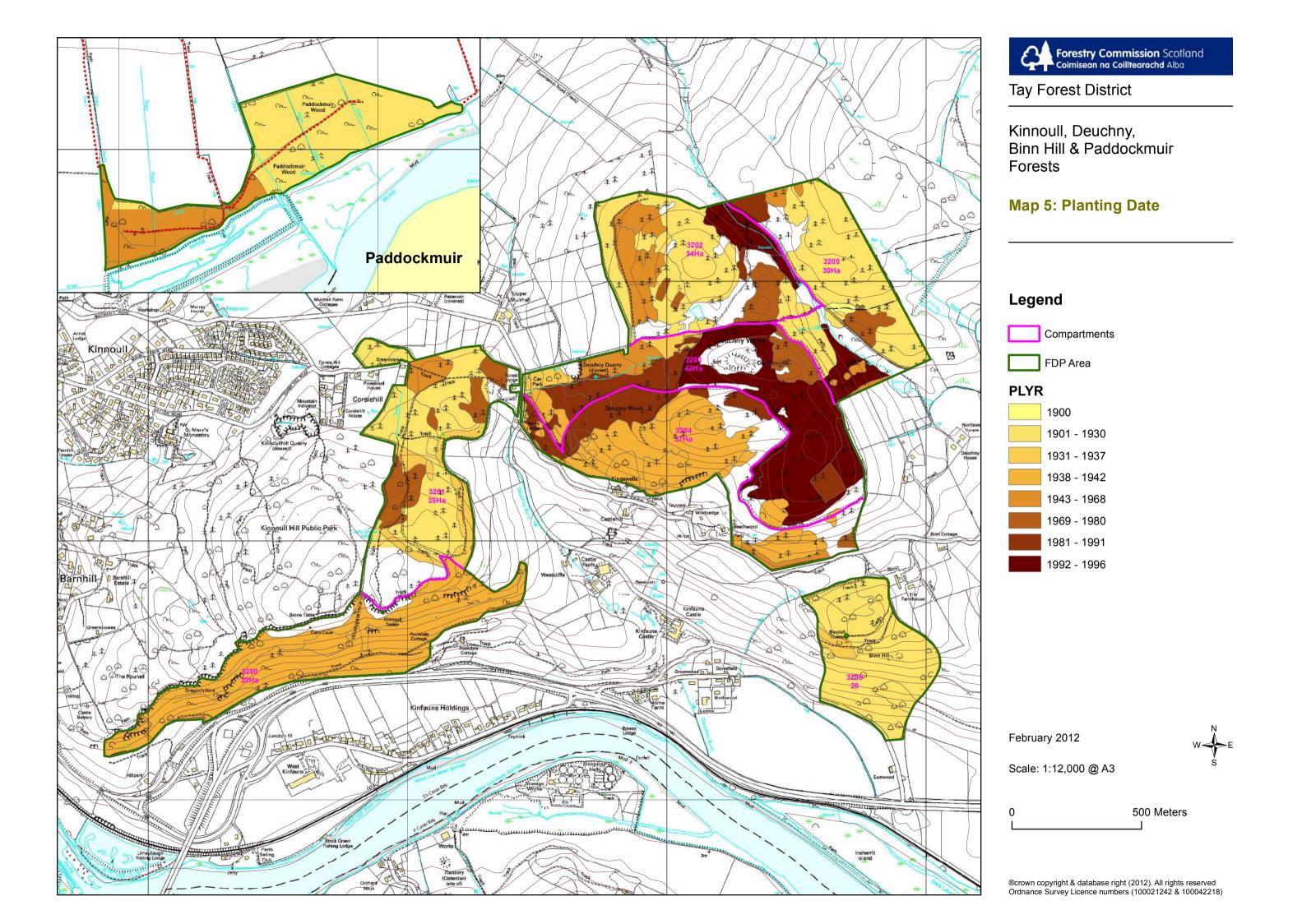


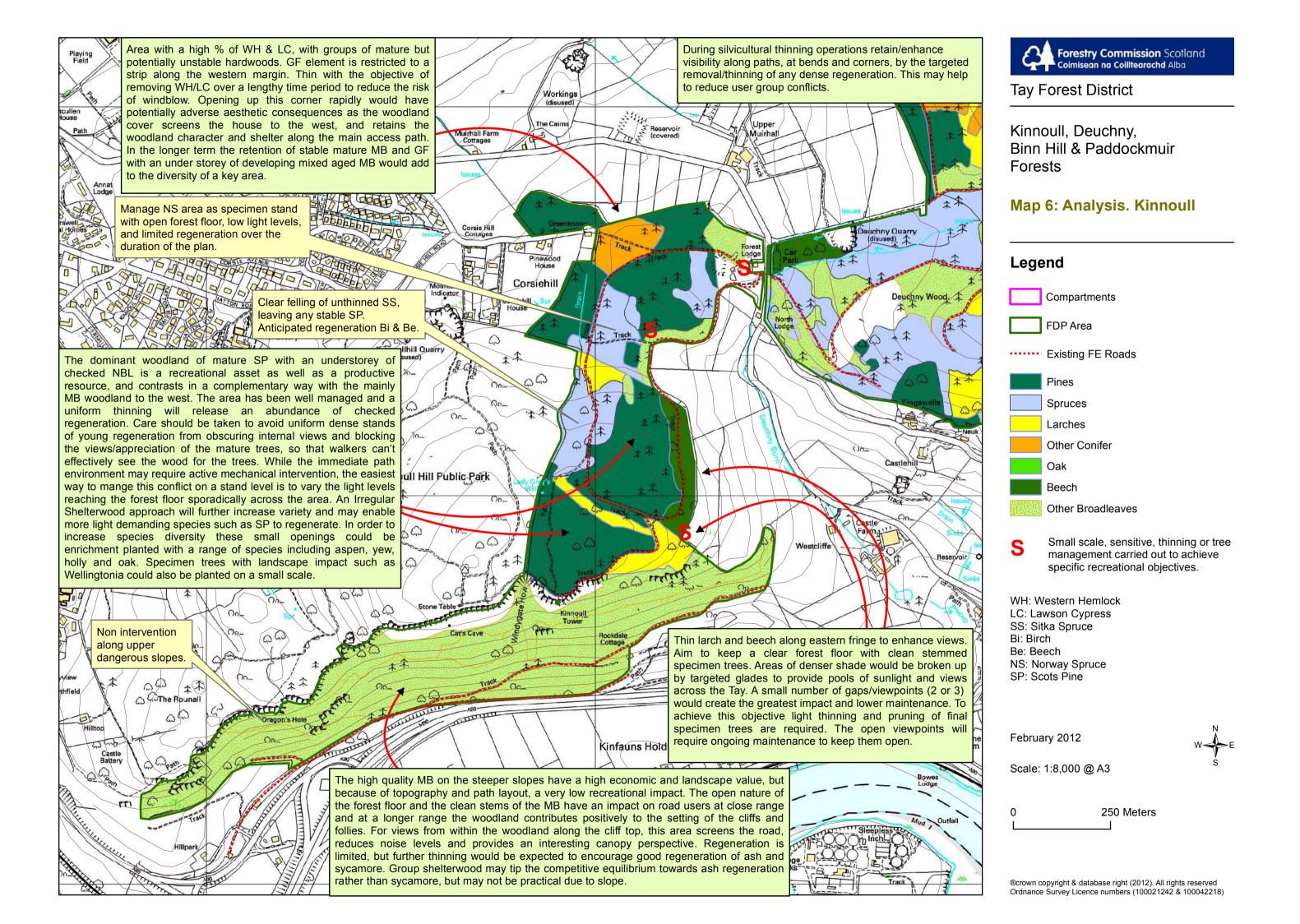


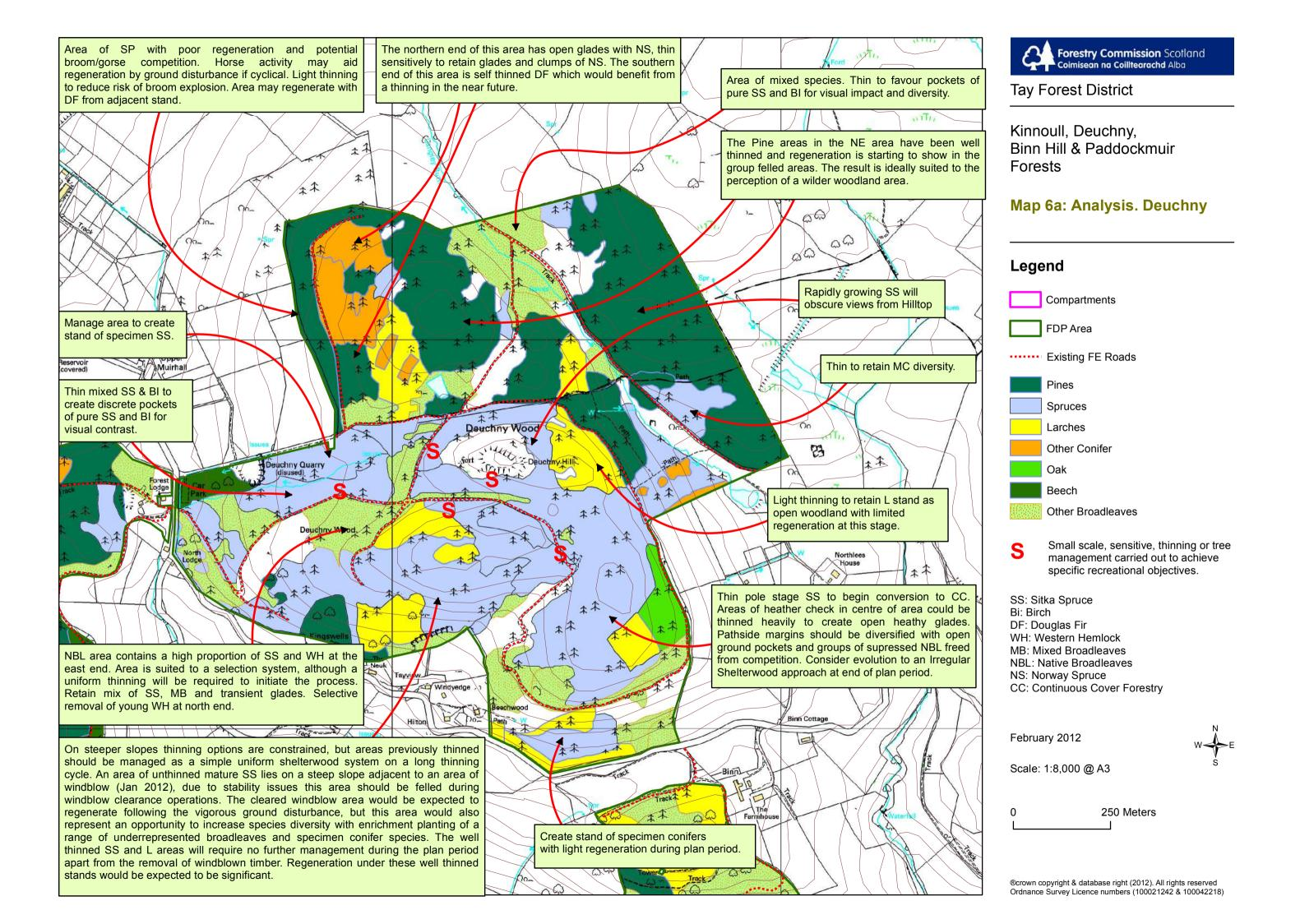


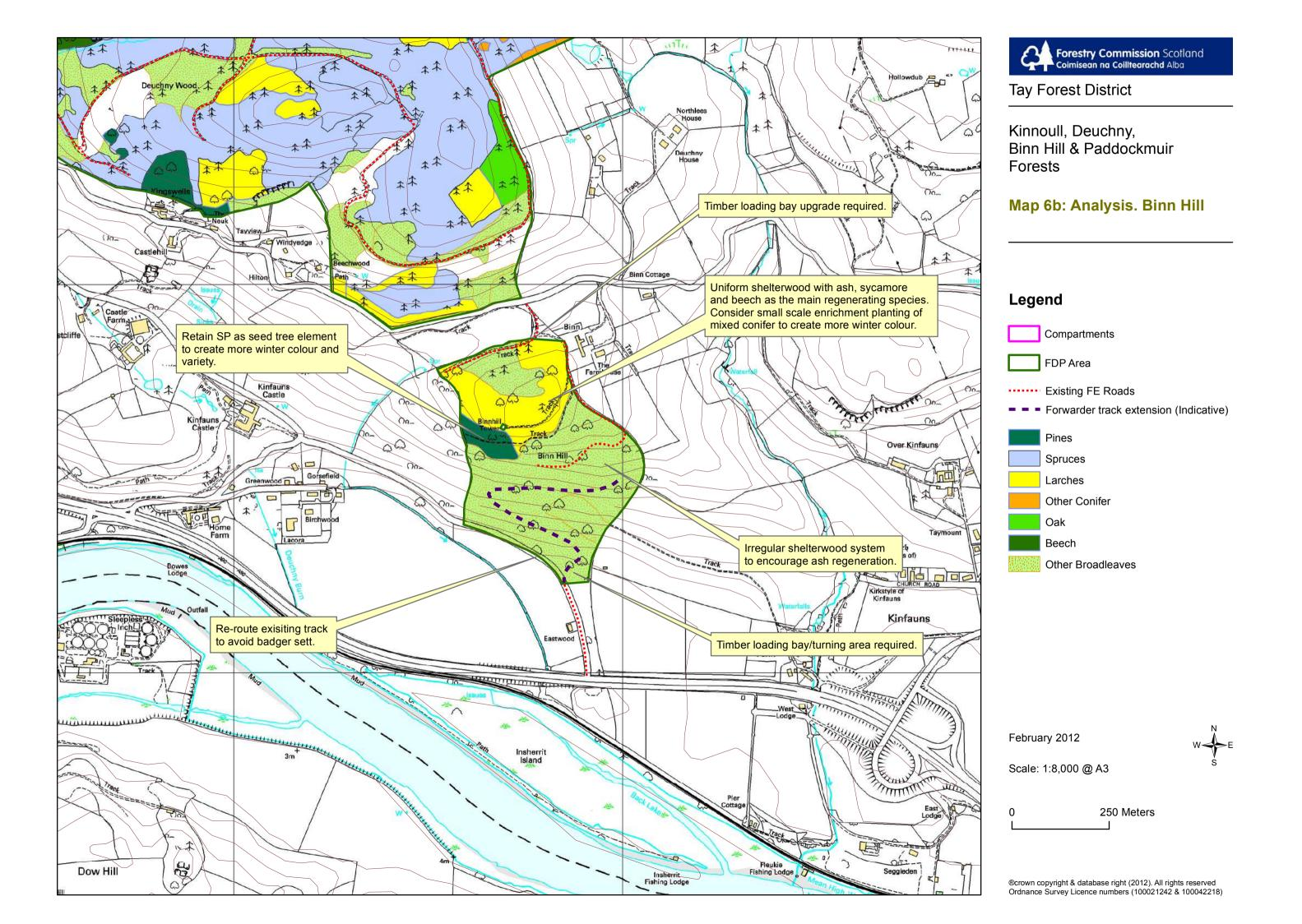


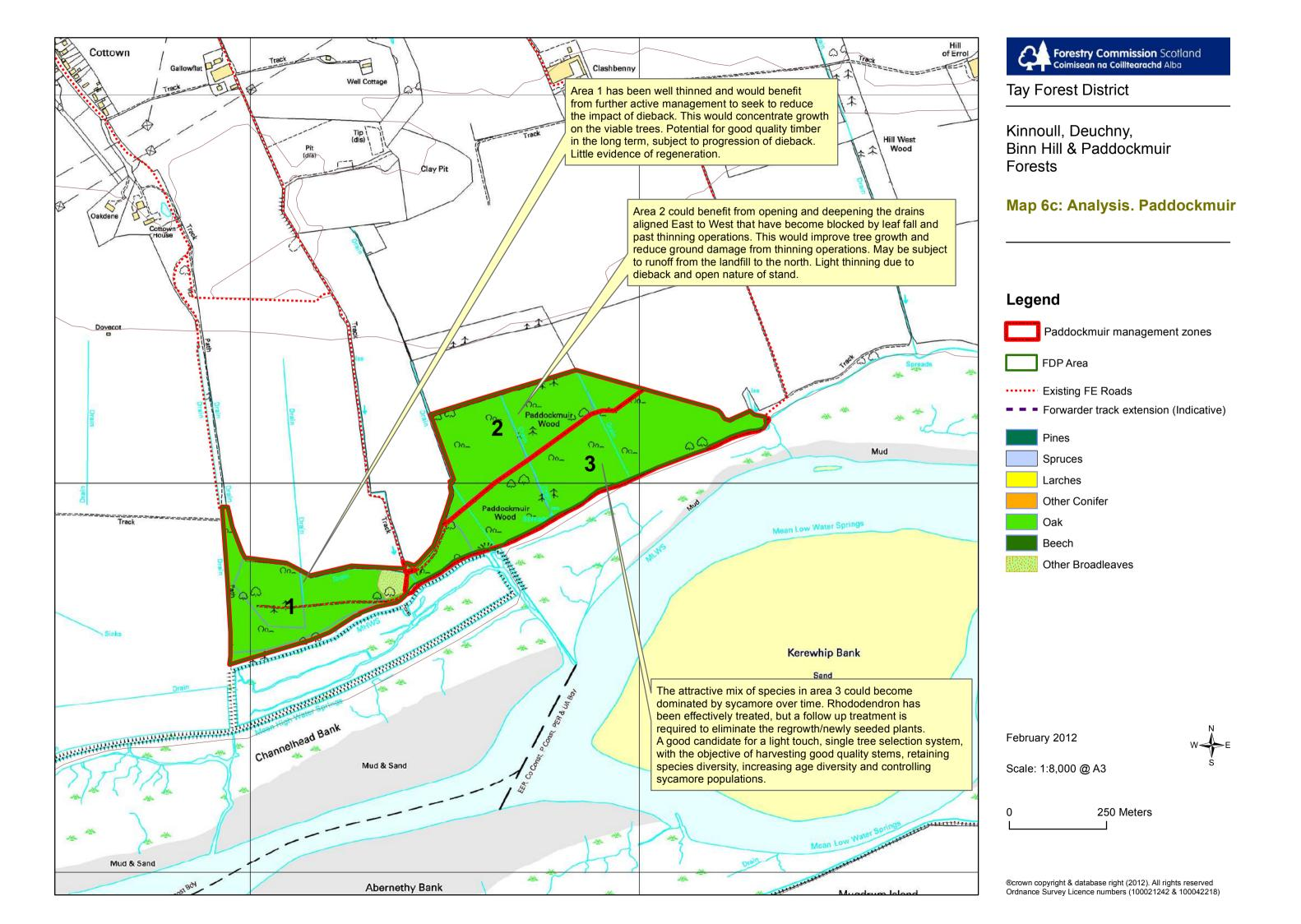


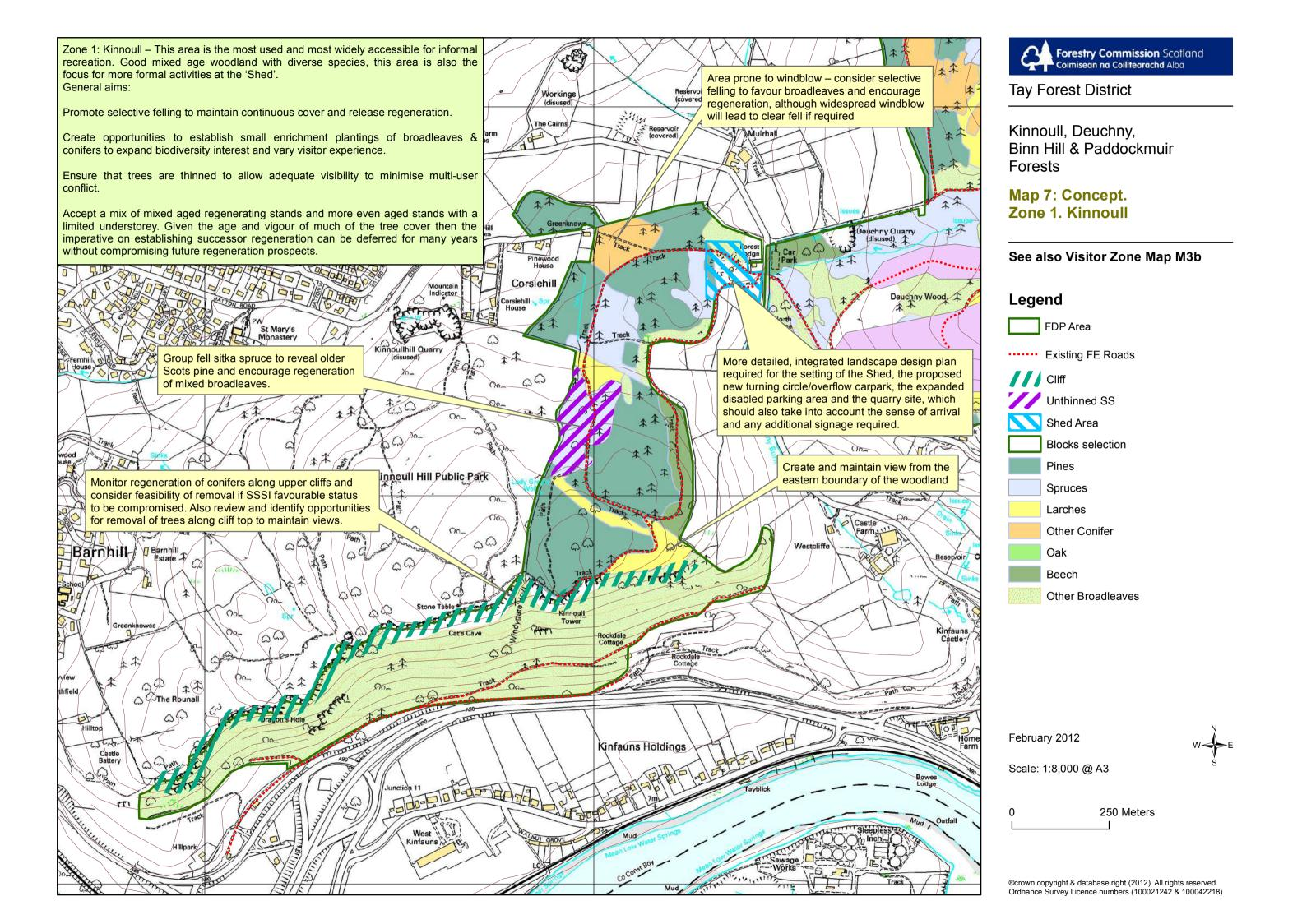


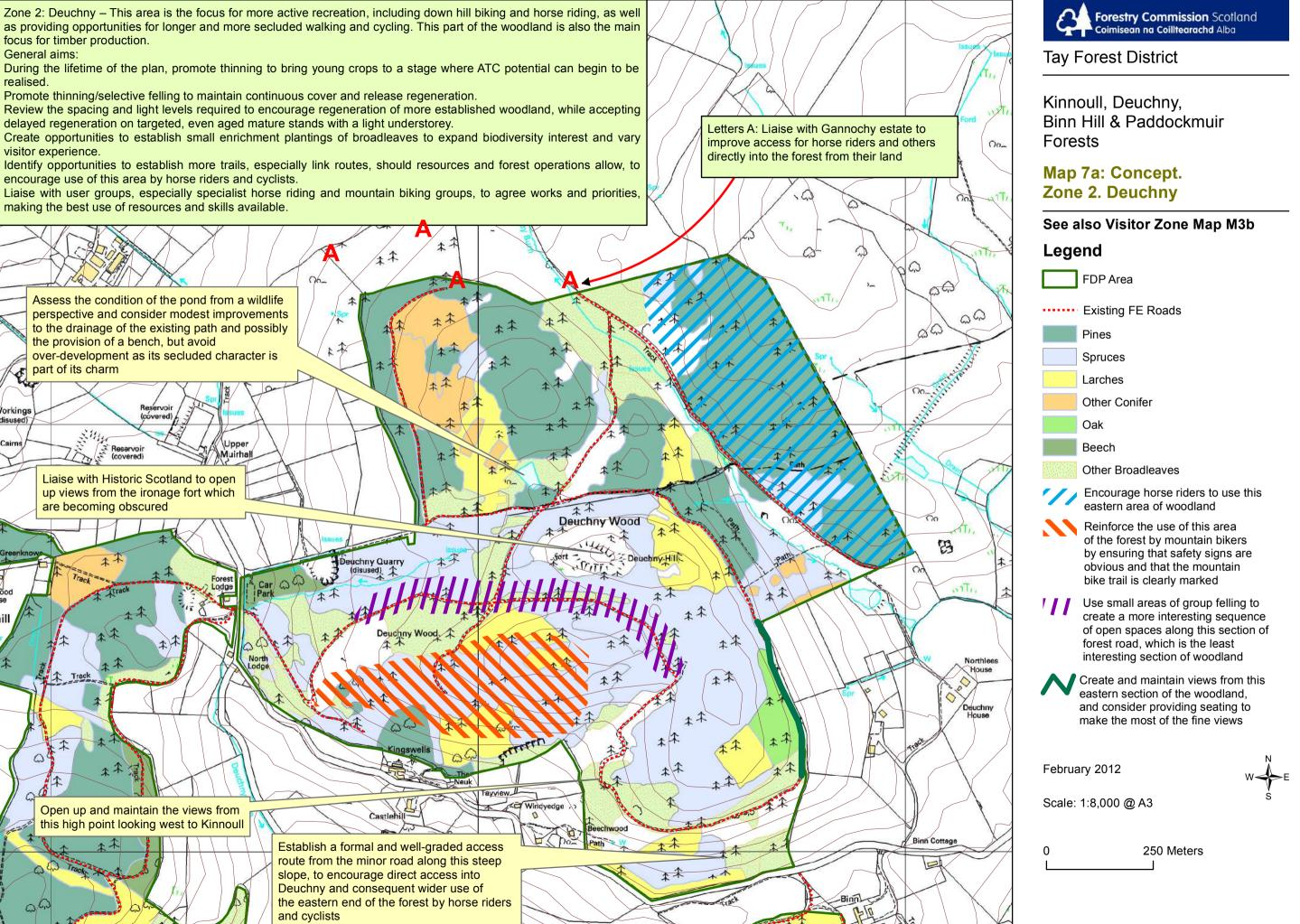












®crown copyright & database right (2012). All rights reserved Ordnance Survey Licence numbers (100021242 & 100042218)

