



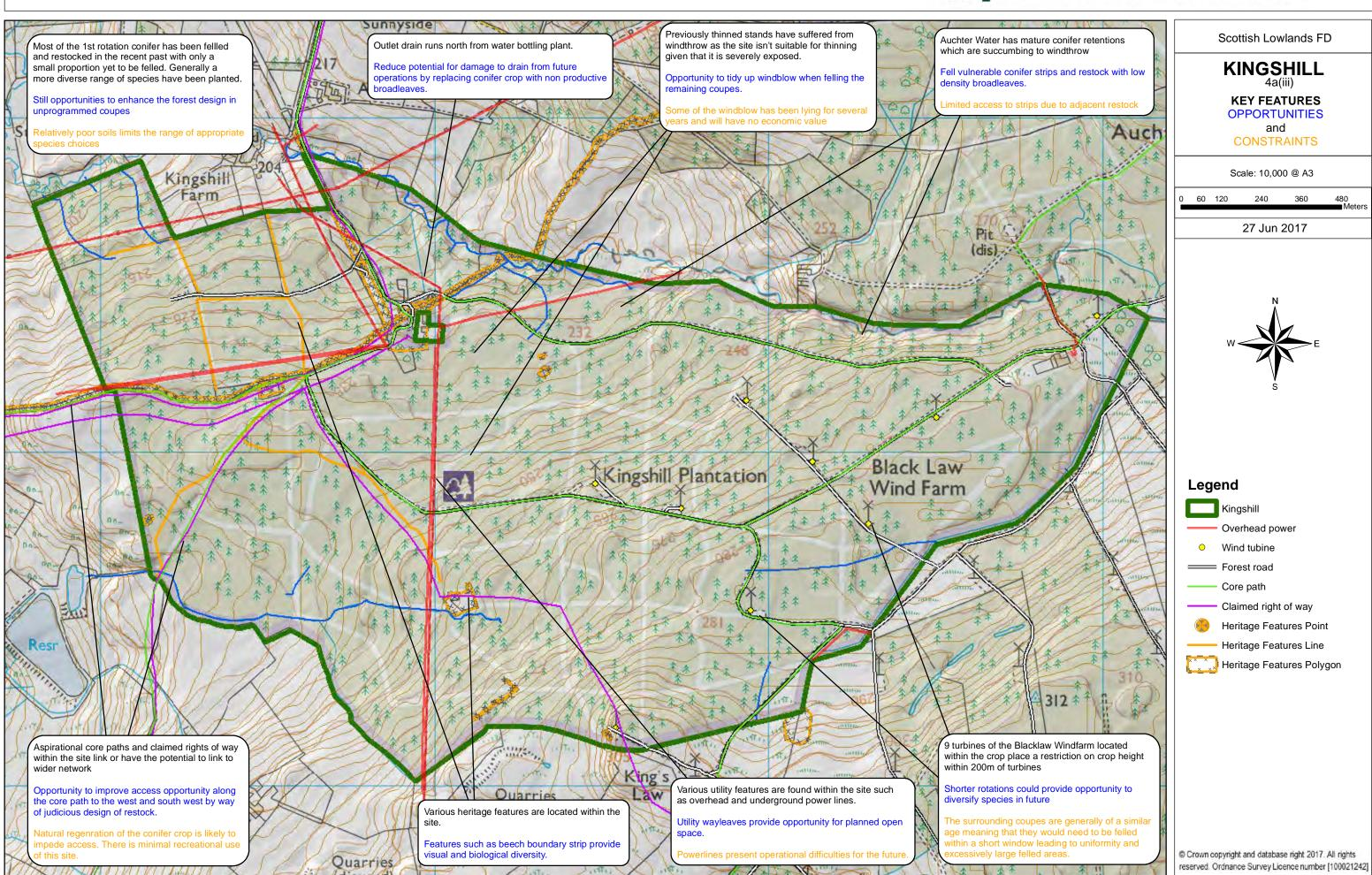
Scale: 10,000 @ A3

27 Jun 2017

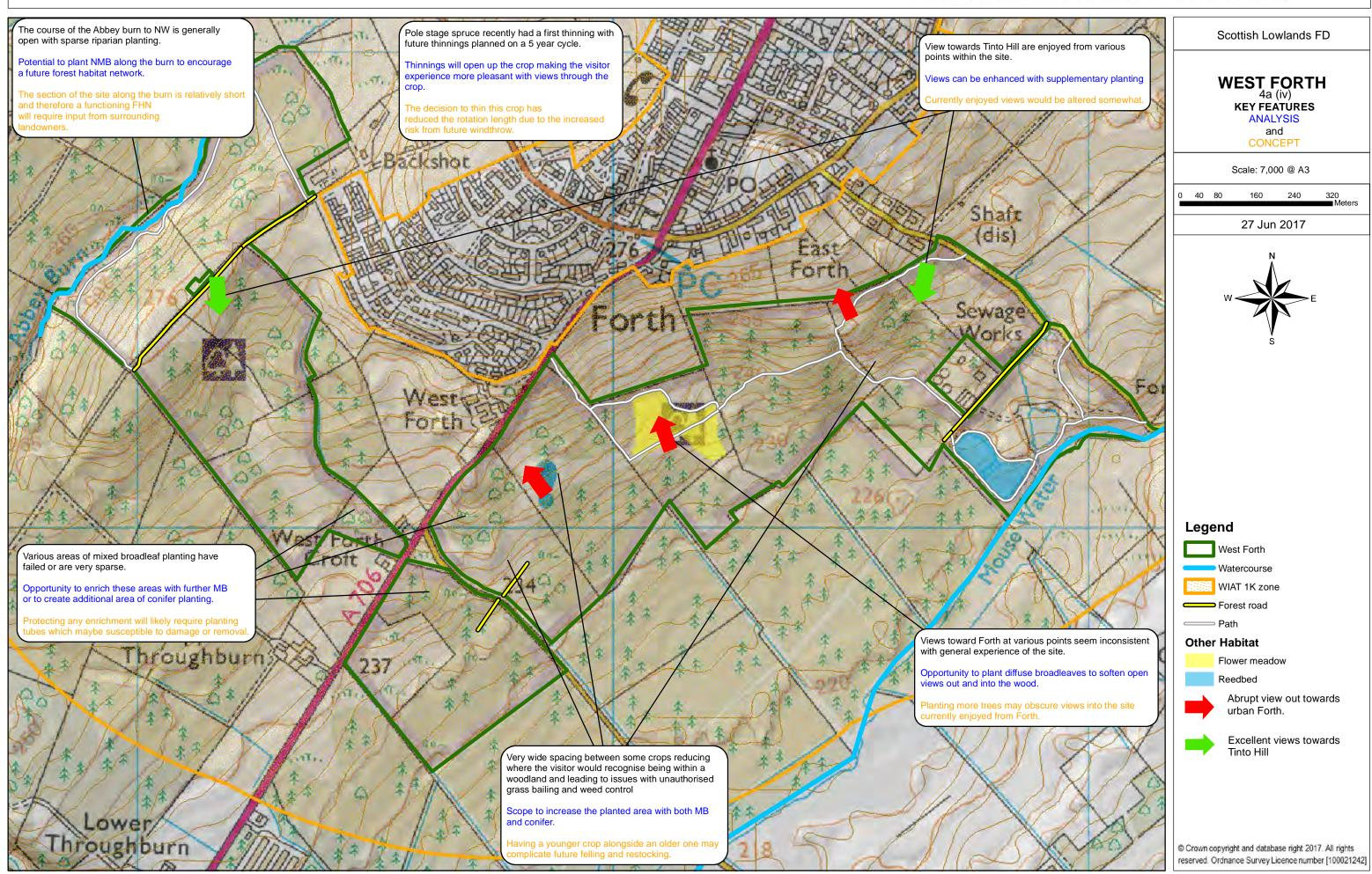
WOODMUIR 4a(ii) **KEY FEATURES OPPORTUNITIES** and

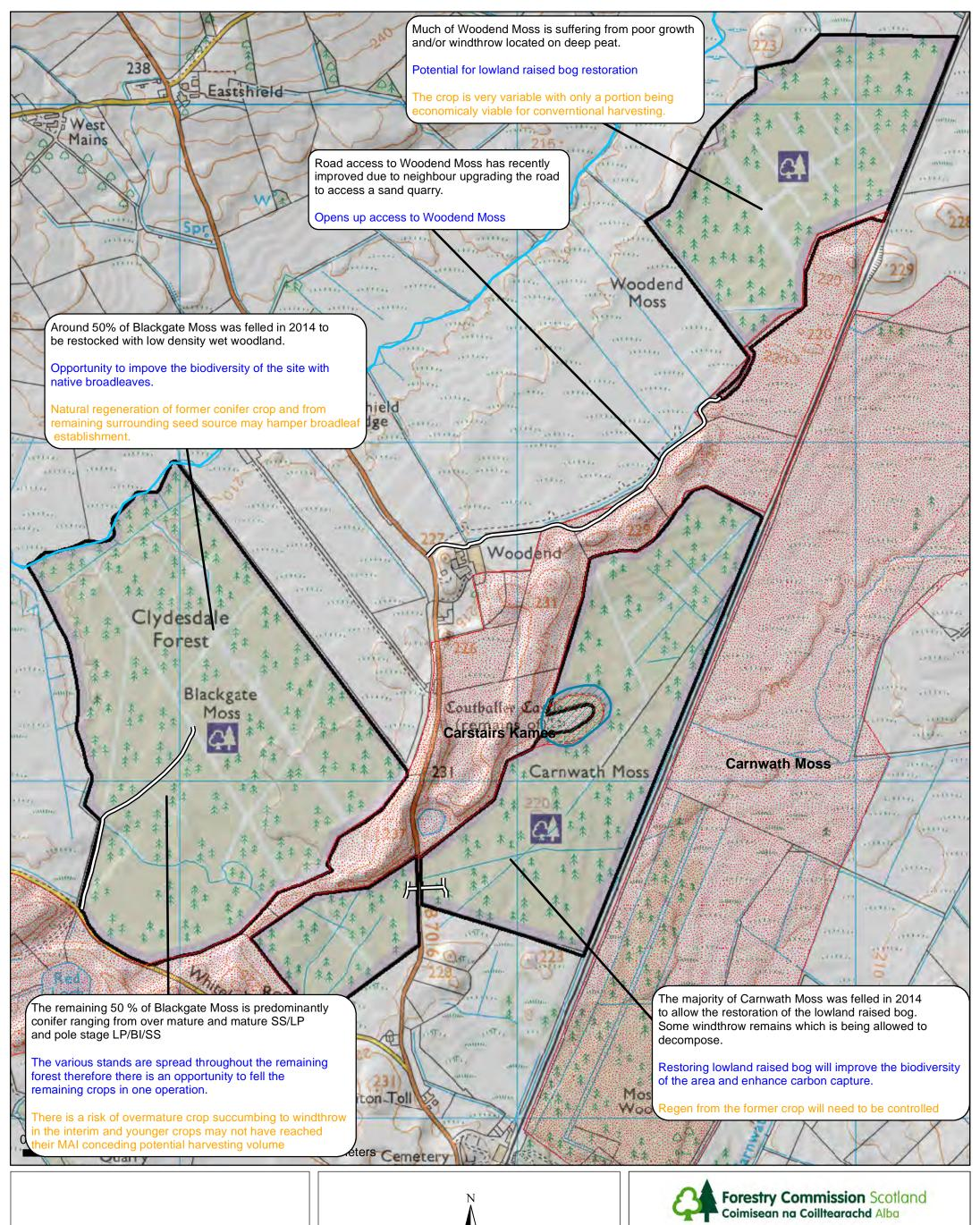
CONSTRAINTS













The Mosses


Couthalley Castle Scheduled Monument

SSSI

= Forest Access

Dippool Water

© Crown copyright and database right 2017. All rights reserved. Ordnance Survey Licence number [100021242]



Scale: 10,000 @ A3

27 Jun 2017

Scottish Lowlands FD

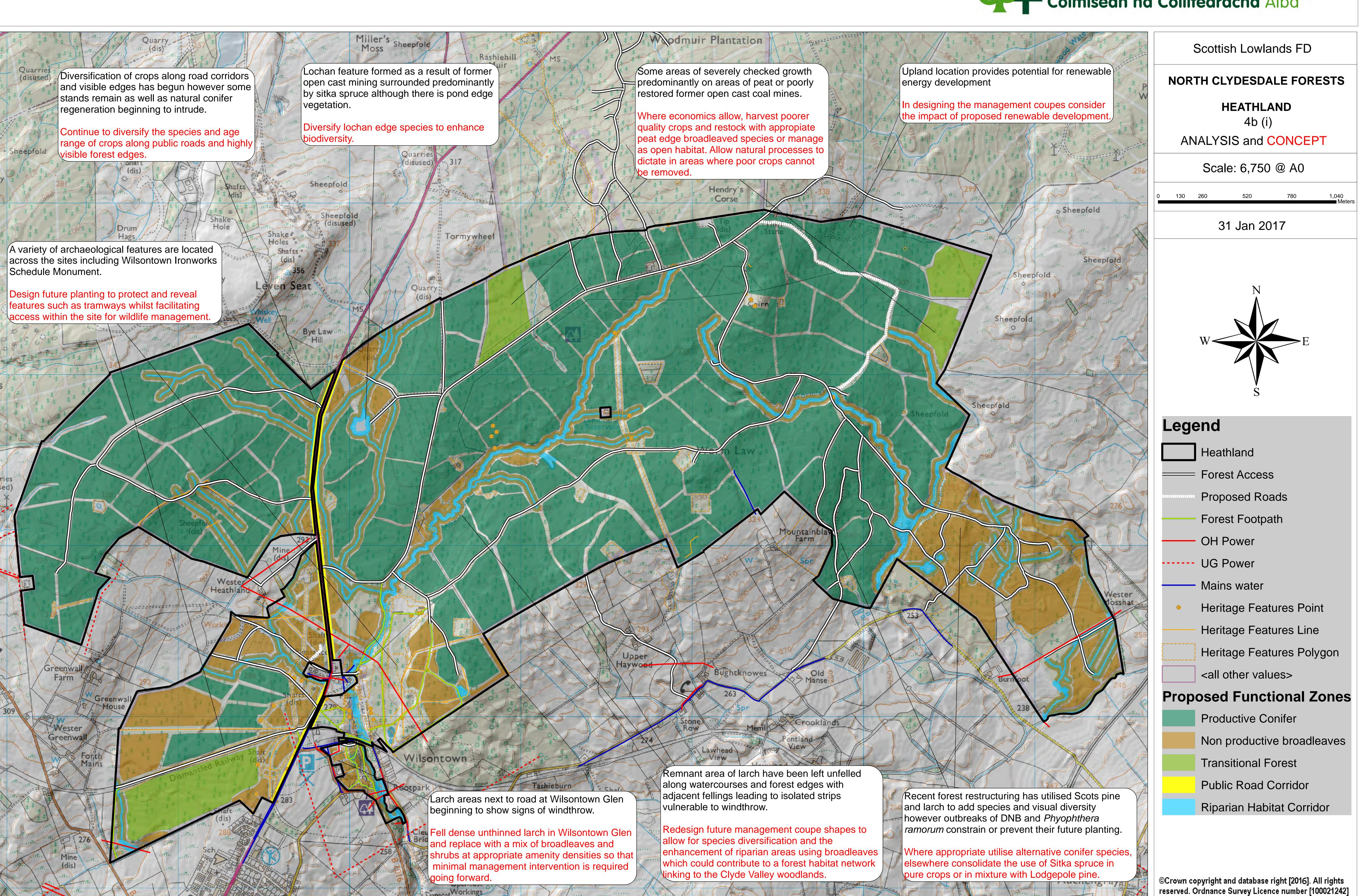
THE MOSSES

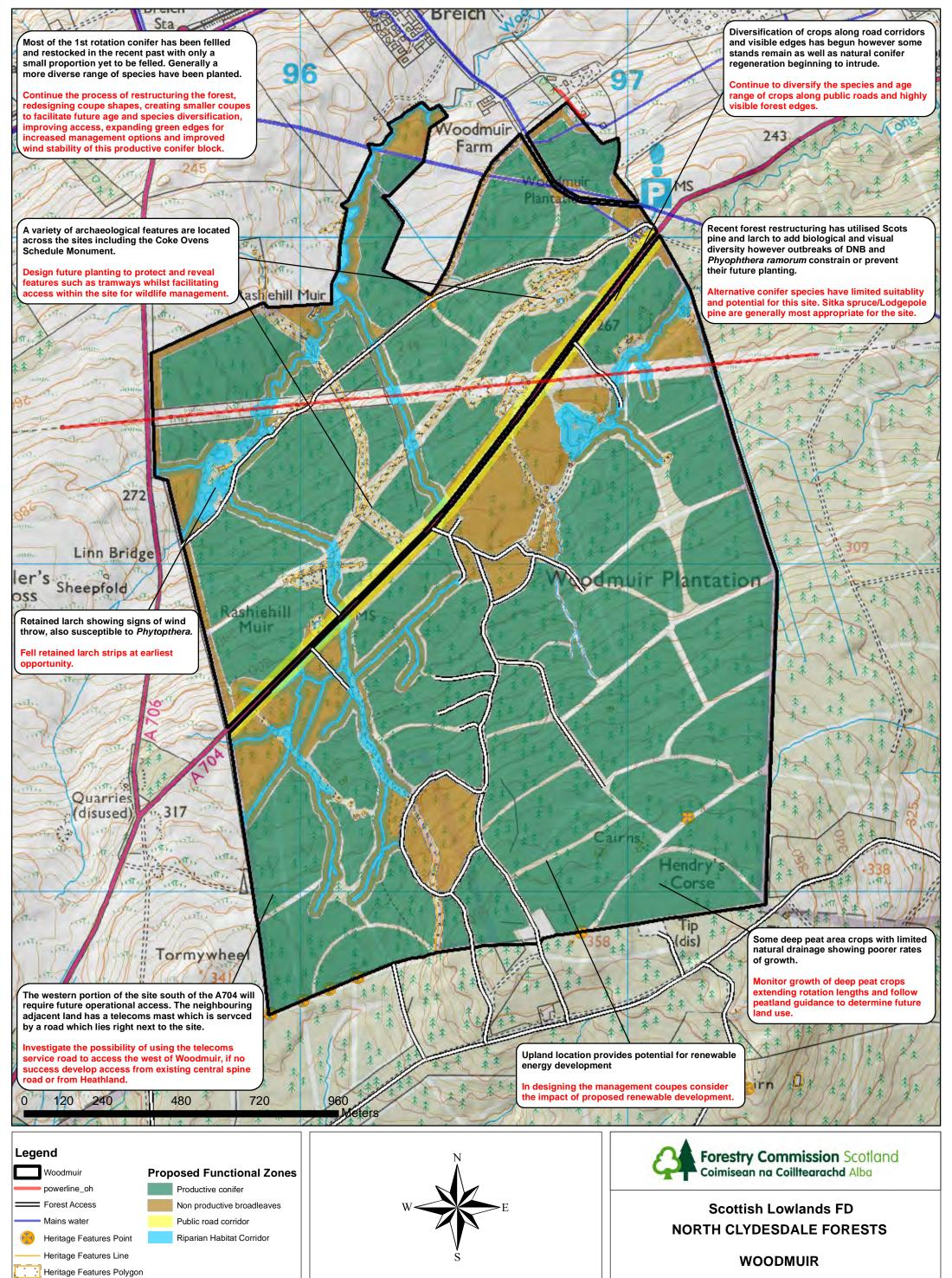
4a (v)

KEY FEATURES OPPORTUNITIES and

CONSTRAINTS







Heritage Features Line
Heritage Features Polygon

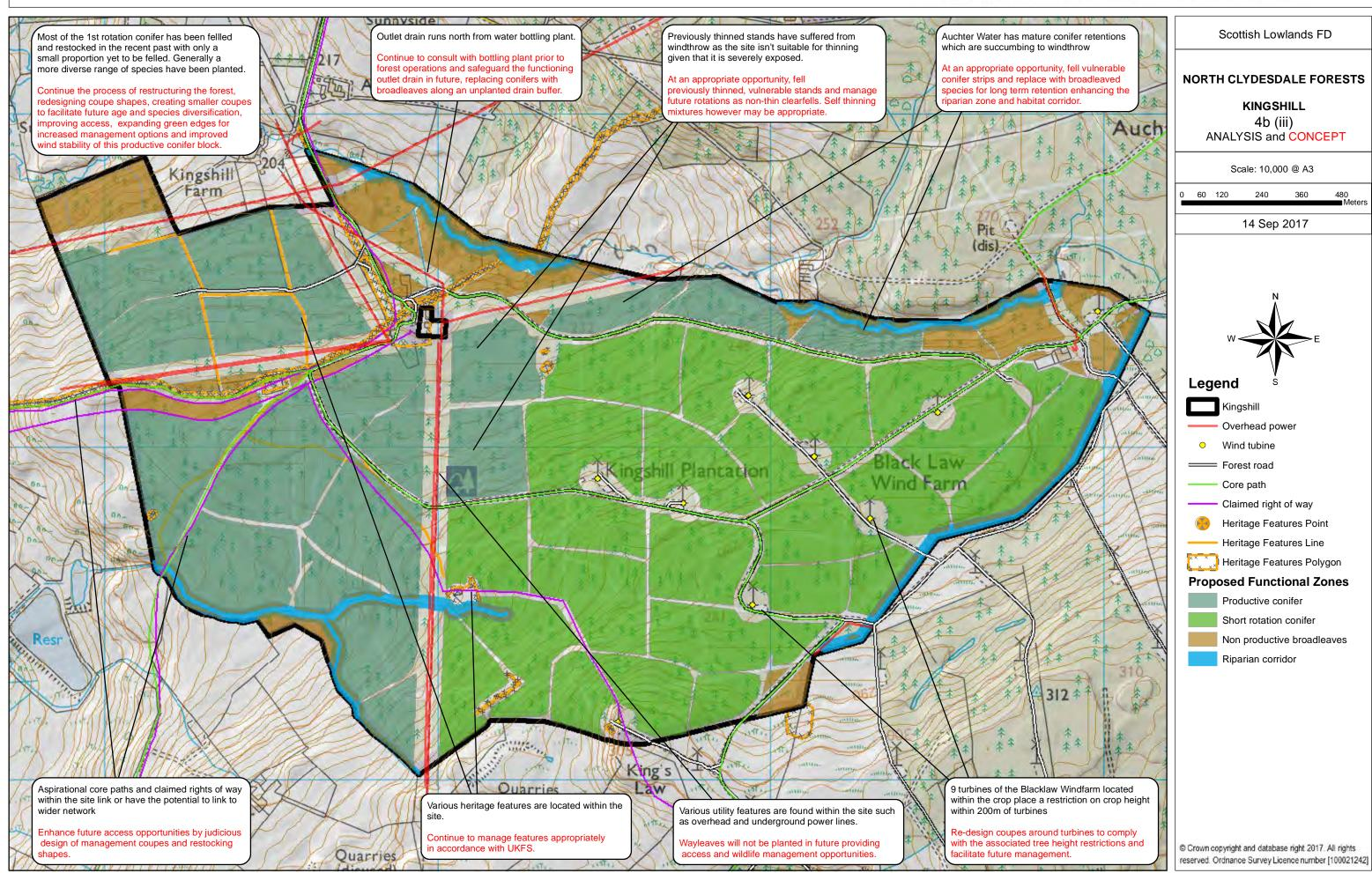
©Crown copyright and database right [2016]. All rights reserved. Ordnance Survey Licence number [100021242]

Scale: 10,000 @ A3

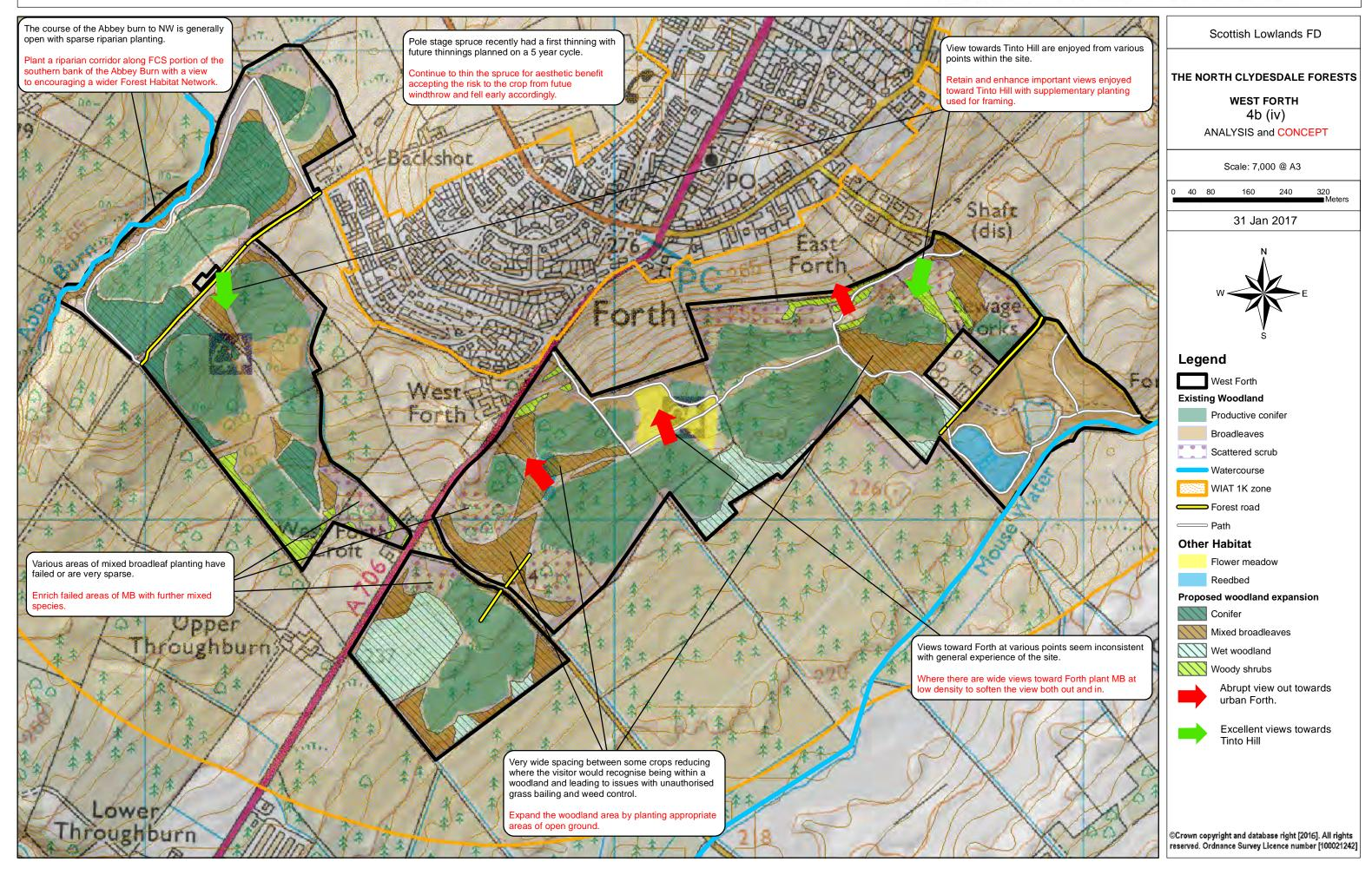
31 Jan 2017

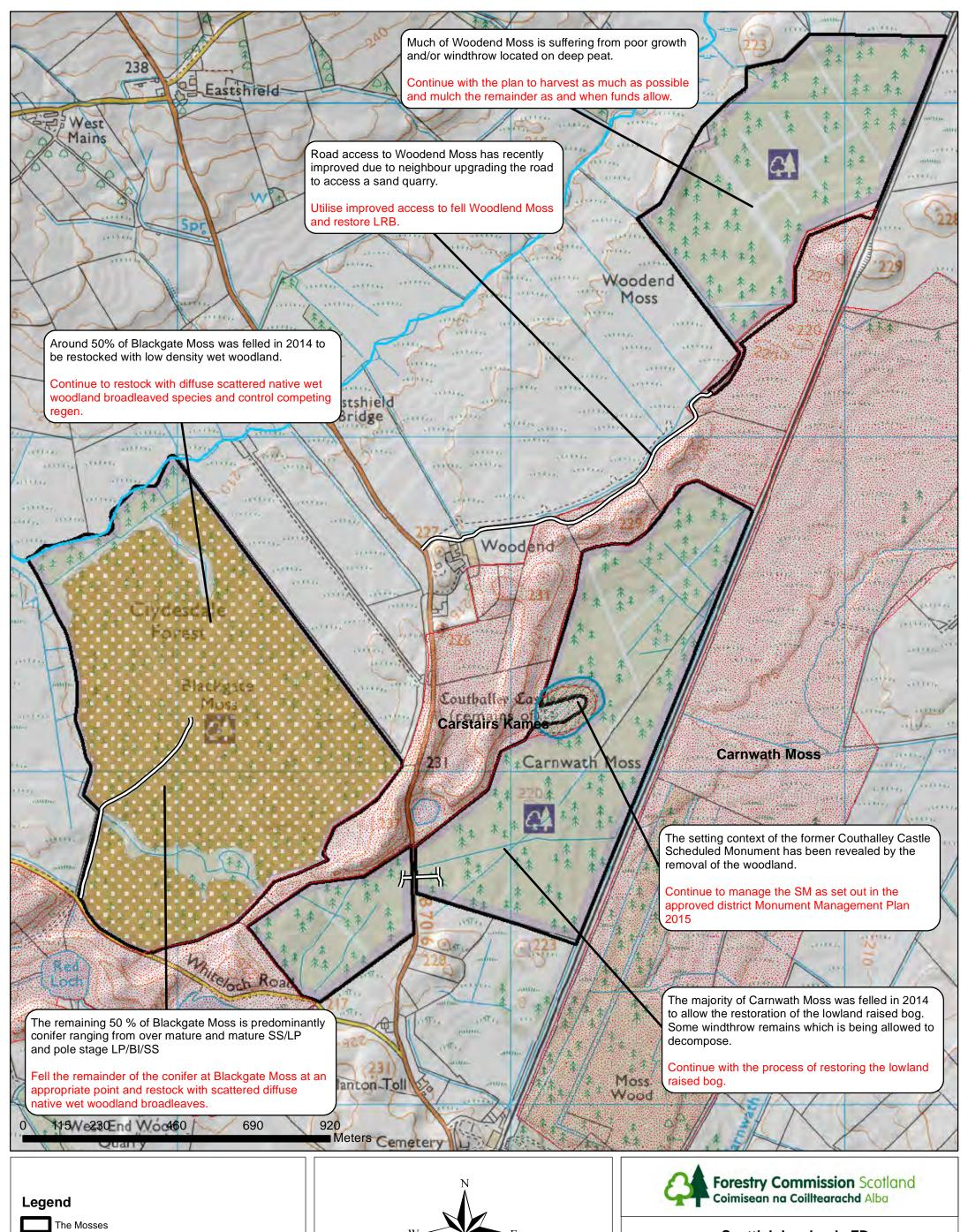
4b (ii)
ANALYSIS and CONCEPT











Non Productive Diffuse Native Wet Woodland

Couthalley Castle Scheduled Monument

SSSI

= Forest Access

Dippool Water

©Crown copyright and database right [2016]. All rights reserved. Ordnance Survey Licence number [100021242]



Scale: 10,000 @ A3

13 Feb 2017

Scottish Lowlands FD THE NORTH CLYDESDALE FORESTS

THE MOSSES

4b (v)

ANALYSIS and CONCEPT